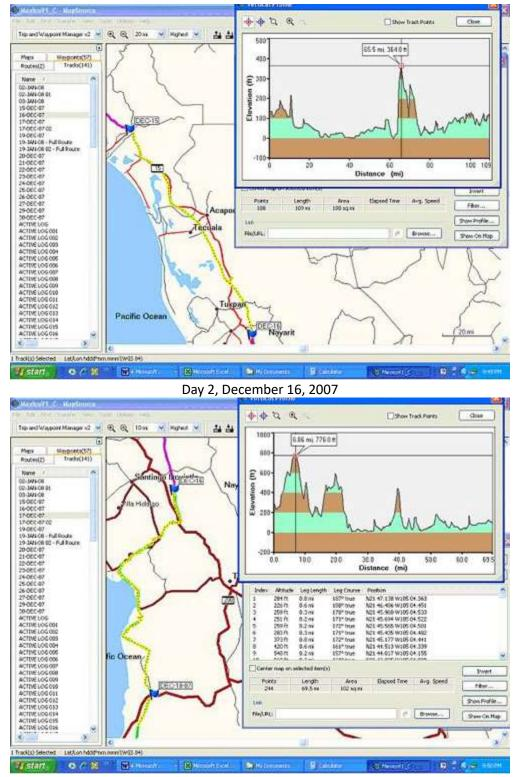
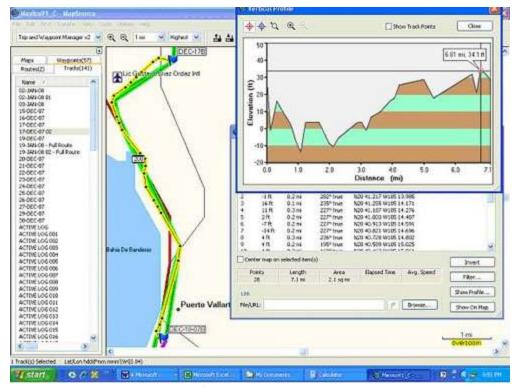


Day 1, December 15, 2007



Part 1 of Day 3, December 17, 2007



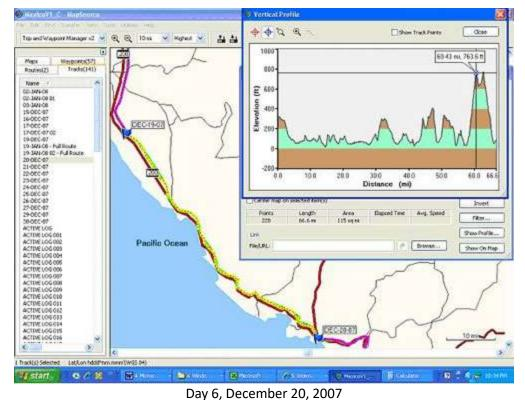
Part 2 of Day 3, December 17, 2007

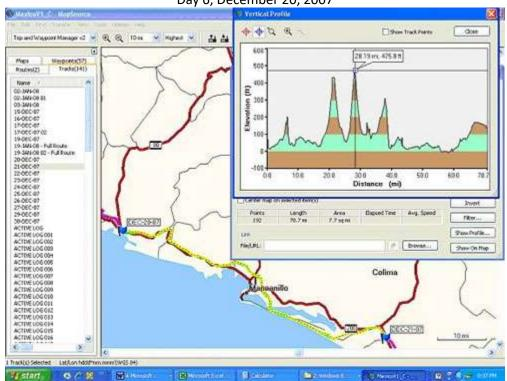
Yellow portion biked; Green on bus with broken bike

Biked 21.31 miles around Puerto Vallarta and took a whale boat. I did not track with GPS since it was flat and not part of the complete route.

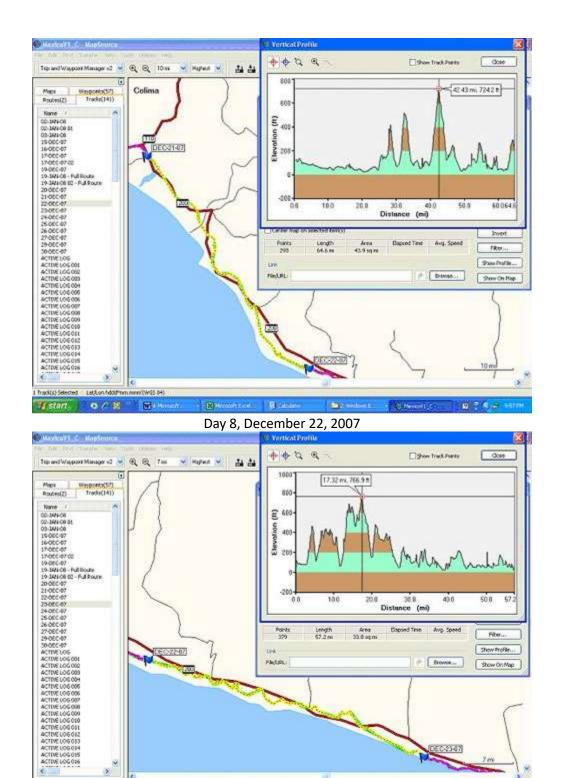
Day 4, December 18, 2007 . 0 × 0 0 44 P P P P Show Track Power Close DED18-078 larta Routes(Z) 3000 21.11 mi. 2484 n Name / 60.094-08 1 60.094-08 1 60.094-08 1 60.094-08 1 6000-087 1 6-000-087 1 2500 2000 3 E 1500 E 1000 500 -500-10.0 20.0 70.0 40.0 50.0 63.6 Distance (mi) WILLIAM NO. 36.002 W105 14.046 NO. 36.002 W105 14.136 NO. 36.000 W105 14.234 NO. 35.500 W105 14.234 NO. 35.504 W105 14.462 NO. 35.504 W105 14.462 NO. 35.504 W105 14.480 NO. 35.504 W105 14.475 NO. 35.504 W105 14.475 NO. 35.504 W105 14.475 NO. 35.504 NO. 35.5 201" true 217" true 210" true 220" true 194" true 233" true 162" true 214" true 214" true 125 ft 06 ft 186 ft 135 ft 111 ft 100 ft 63 ft **Direct** Blapsed Time Avg. Speed Ske Show Profile ... 166 P Brown... Plack Fil. Show On Map Track(s) Selected = Let/Lon/hddd*nm/mm/(WGS-04) G (S Waterest Fatherston & Silvers Co.

Day 5, December 19, 2007





Day 7, December 21, 2007

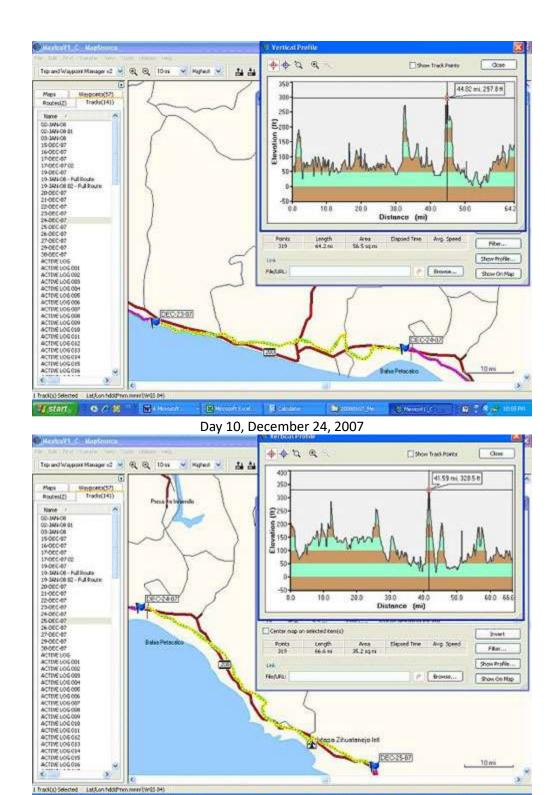


Day 9, December 23, 2007

B 7 4 +

0.08 Bin

1 start

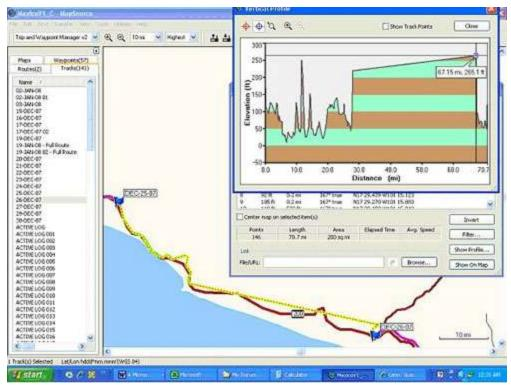


Day 11, December 25, 2007

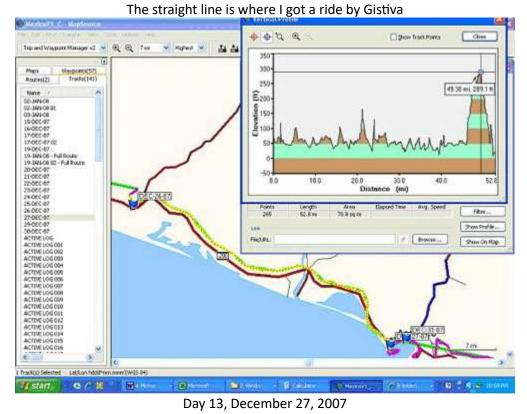
D - 8 - --

6.08 WHILE

& start

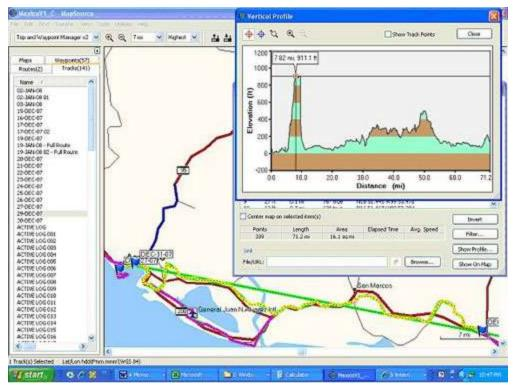


Day 12, December 26, 2007



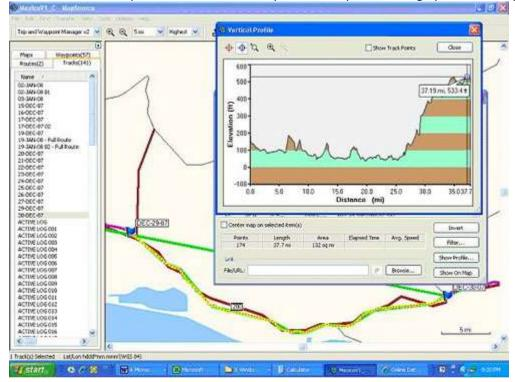
Biked 11.58 miles around Acapulco and got bike fixed. I did not use my GPS on this day.

Day 14, December 28, 2007

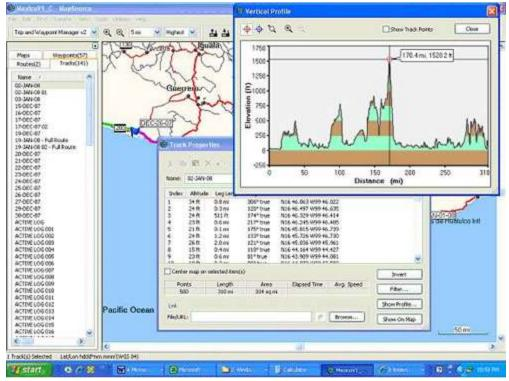


Day 15, Decmber 29, 2007

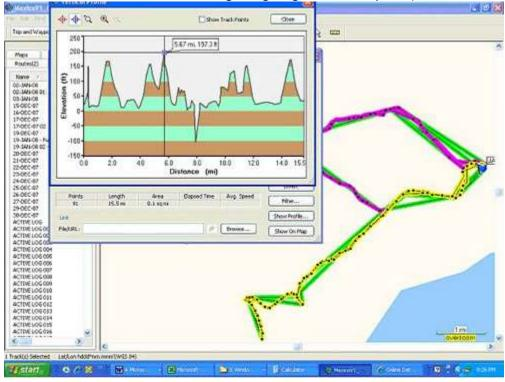
Oops turned off GPS near top of hill – the hill actually continue uphill near high point on this profile.



Day 16, December 30, 2007 Biked 7.4 miles around Acapulco Day 17, December 31, 2007

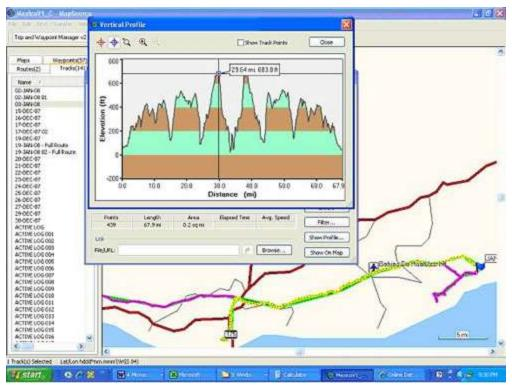


Day 18, January 01, 2008 – Miles driven in Rental car (the profile looks wrong – the high point should have been near the beginning – right out of Acapulco)



Day 19, January 02, 2008

Odometer biked miles was 17.41, I had trouble getting the exact start and stop point on my GPS and I went all the way to the beach. The GPS profile shows me at 100 feet elevation and I never went negative. The above profile is what I was able to get off my GPS, but is not 100% accurate (but very close).



Day 20, January 03, 2008

No Biking – went bird watching

Day 21, January 4, 2008

No Biking – Started drive back to Acapulco

Day 22, January 5, 2008

No Biking – Finished driving back to Acapulco and then flew back to Portland, Oregon Day 23, January 6, 2008