

Entire trip –La Paz, Mexico to Cabo San Lucas, Mexico to Mazatlán, Mexico.

Baja Fery Image: Day_01 Color: Magenta Concei Index Time Elevation Depth Temperature Leg Length Leg Time Mare: Day_01 Color: Magenta Cancei Index Time Elevation Depth Temperature Leg Length Leg Time Model: Model: Model: String: Model:	La Paz
Name: Day_01 Color: Magenta Cancel Index Time Elevation Depth Temperature Leg Length Leg Time 1 4/24/2018 30:55:527.4M 119 fr 0.1=# 0:0:01.01 1 4/24/2018 30:58:56.4M 55 fr 0.1=# 0:0:02.2F 4 6/24/2018 30:58:56.4M 55 fr 0.1=# 0:00:2F	
Index Time Beviation Depth Temperature Leg Length Leg Time Image: Control of the control	
I 4/24/2018 10:57:27 AM 119 ft 0.1 = 0<101 J 6/74/2018 10:57:27 AM 100 ft 0.1 = 0<00:25	
J 5/24/2018 10:58:28 AM b08 ft 0.1 ms 0:00:25 B 6/24/2018 10:58:56 AM 95 ft 0.1 ms 0:00:27 4 6/24/2018 10:59:25 AM 82 ft 0.1 ms 0:00:34	
a 6/24/2018 10:58:56 AM 95 ft 0.1.44 0.000/29 4 6/24/2018 10:58:55 AM 87.ft 0.1.44 0.000:34	
504701 101919 M At 1.1 m 0.0277	
6 6/24/2018 11:00:26 AM 62 ft 0.1m 0:00:35	
Baha la Pa	
La Paz Bus 243 22 8 mi 1 4 co mi 10 50 23 8 mi 1 4 co mi	
a la Par Hotel	
Brief Links Show Profile	
Entenada la Paz	

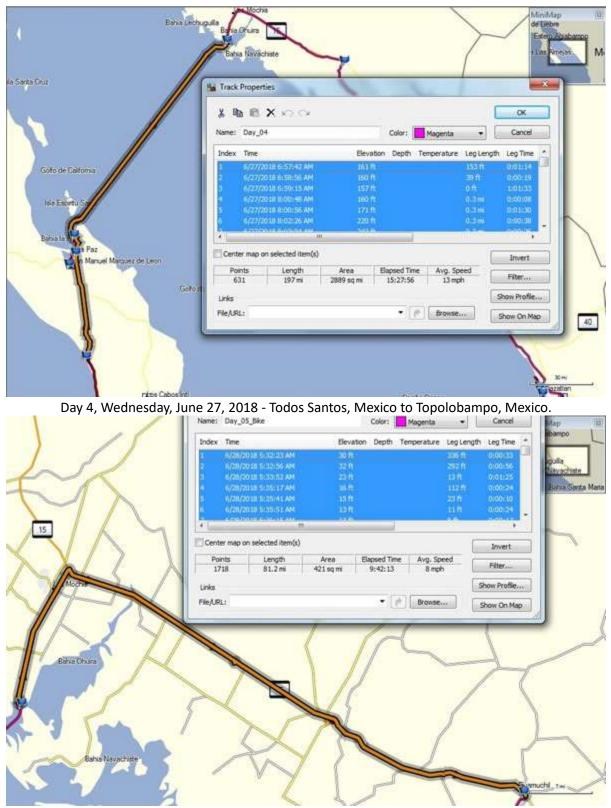
Day 1, Sunday, June 24, 2018 – La Paz, Mexico from Baja Ferry to welcome sign.

		Bar	ia Las Almejas					Ide Exerts Sarts		MiniMap Balaa Las Angiat Paofe
Track i	Propertie	5				<u>}</u>		Pa		
X 80	n m >	(và à				(ОК		nuel Marguez de Leor	5
Name:	Day_02		_	Color:	Magenta	•	Cancel			
Index	Time		Elevator	Depth	Temperature	Leg Lengt	LegTime	- I		1
1	6/25/201	8-9-24:06 AM	-120 ft			361 ft	0:02:50			
		8 9:26:56 AM	98 ft				0:02:38			
		8 9:29:34 AM	87 ft.				0:03926			
100 million (100 m		8 9:33:00 AM	-41 ft				0:02:05 0:02:27			
10 C		8-9:37:32 MM	-41.ft			0.1 m	0:02:42		5	
é.				_					2	
Cente	r map on :	selected item(s)				E	Invert			
Poin	nts	Length	Area E	lapsed Tin	ne Avg. Sp	eed _		-	n	
43	8	109 mi	435 sq mi	11:14:06	10 mp	h L	Filter		1	
Links						6	Show Profile		N.	tas Cabos Int
File/URL				•	(*) Browse.		Show On Map		1	
				1	Pacific Ocean					1 2-

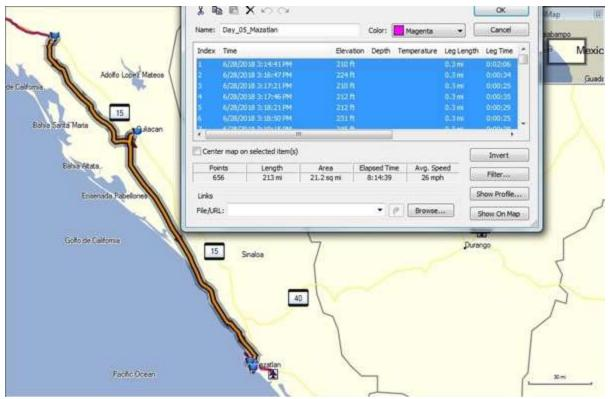
Day 2, Monday, June 25, 2018 – La Paz, Mexico to Cabo San Lucas, Mexico.

1 1	X BEX OO			ок	
	Name: Day_03	Color:	Magenta •	Cancel	
	Index Time	Elevation Depth	Temperature LegLeng	th Leg Time 🔶	
N.	1 0/26/2018 7:45:59 AM	-91 B	9 B	0.00:17	
	2 6/26/2010 7:46:16 AM 3 6/26/2010 0:11:54 AM	-45 ft -42 ft	o ft a ft	0:25:38 0:07:17	
5	4 6/26/2018 8119:11 AM	43.01	0.00	0:21:44	
ALC: N	 6/26/2018 8:40:55 AM 6/26/2018 8:40:55 AM 	-46.ft -43.ft	0:248 9/248	0:01:25 0:03:47	Ric Ocean
	CONTROL OF ANY				
	Center map on selected item(s)			Invert	
U	Points Length	Area Elapsed Ti		Filter	
M	771 68.6 ≈	114 sq mi 15:16:2	6 4 mph	in contribution of	
1	Links			Show Profile	
	Fle/URL:	•	(* Browse	Show On Map	

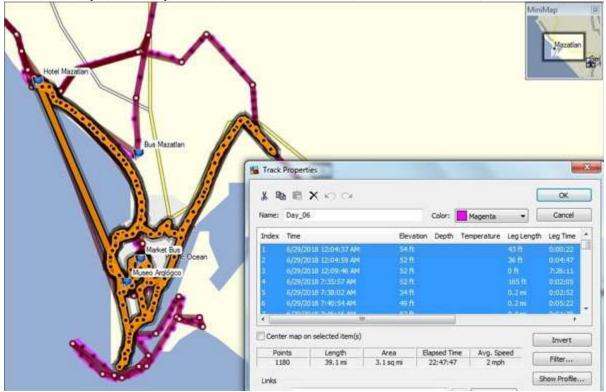
Day 3, Tuesday, June 26, 2018 - Cabo San Lucas, Mexico to Todos Santos, Mexico.



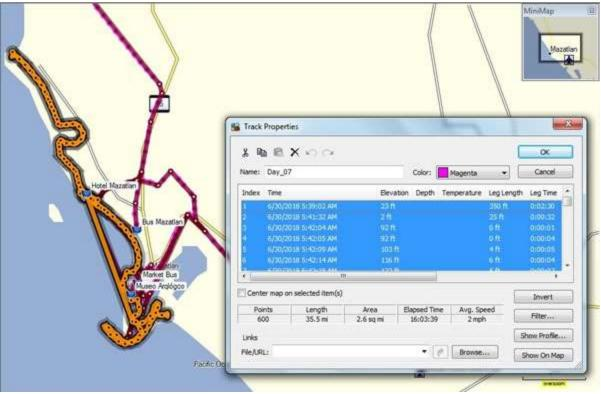
Day 5, Thursday, June 28, 2018 Cycling Topolobampo, Mexico to Guamúchil, Mexico.



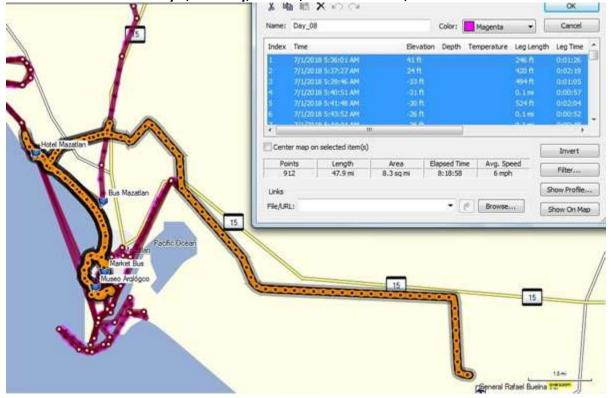
Day 5, Thursday, June 28, 2018 Bus Guamúchil, Mexico to Mazatlán, Mexico.



Day 6, Friday, June 29, 2018 - Mazatlán, Mexico.







Day 8, Sunday, July 1, 2018 - Mazatlán, Mexico.